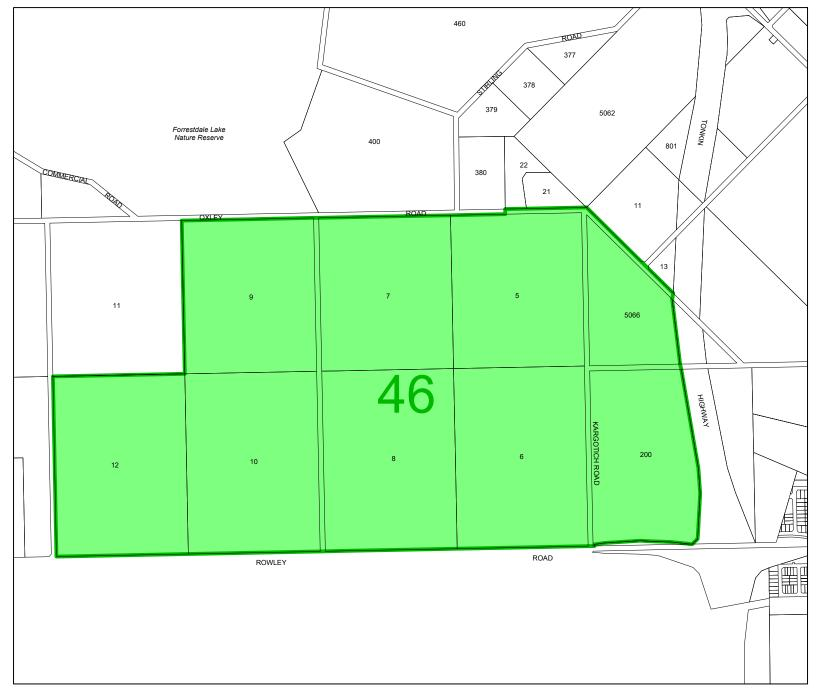
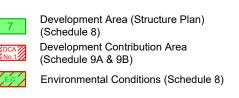
EXISTING ZONING - SPECIAL CONTROL AREA MAP 3



PROPOSED ZONING - SPECIAL CONTROL AREA MAP 3



LEGEND



- Armadale Redevelopment Area Boundary

NOTE: The reservations are shown diagrammatically and do not purport to represent the road reservations shown in the Metropolitan Region Scheme and information in respect to road widening requirements for these roads should be obtained from the Department of Planning


AMENDMENT No. 116

City of Armadale Town Planning Scheme No. 4

Special Control Area Map 3

DATE 5 April 2018 - REVISION 1801

p:\autocad\town_planning_schemes\town_planning_scheme_no4\scheme_amendments\sca_map_3_amendment\sca3_amendment_no_116.dwg



Based on information provided by and with the permission of the Western Australian Land Information Authority trading as Landgate (2012). Aerial photograph supplied by Landgate, Photomaps by NearMap.

SCALE 1 : 15000

CITY OF Armadale